

# **EITI REQUIREMENT 2.3**

## **Register of licenses**

**Guidance Note** 

October 2021

This note has been issued by the EITI International Secretariat to provide guidance to implementing countries on meeting the requirements in the EITI Standard. Readers are advised to refer to the EITI Standard directly, and to contact the International Secretariat to seek further clarification.

Contact details can be found at <u>www.eiti.org</u>

EITI International Secretariat Rådhusgata 26, 0151 Oslo, Norway +47 222 00 800 secretariat@eiti.org

## Contents

Executive summary	_4
Overview of steps	6
Requirement 2.3	7
How to implement Requirement 2.3	8
Step 1: Understand the license register	8
Step 2: Assess the comprehensiveness of information about licenses	10
Step 3: Ensure that information is publicly available	15
Further resources	19

## **Executive summary**

Most resource-rich countries have registries to help them manage their extractive industry licensing systems. License registries are databases that contain documentation related to all exploration, development and extractive rights awarded to companies. The format of such databases varies from Excel spreadsheets to sophisticated, online systems with geographical, geological and other contextual information, such as license documents.

Public disclosure of license registers enables citizens to know which companies have been awarded rights to exploit their natural resources, for what purpose, and where. This enables public oversight of extractive activities at the project level, i.e. by oil field or mine. Keeping an accurate registry system is essential to encourage investment, clarify property rights, mitigate environmental degradation, help avoid conflicts over the ownership and location of extractive sector activities, and improve oversight and accountability in the license allocation process.

Requirement 2.3 of the EITI Standard requires implementing countries to maintain up-to-date and comprehensive license registers. Registers and cadastres should document specific information for all active extractive rights, including the companies that are awarded rights and the commodities, geographical area, and time period covered by each license. Where there are legal or practical barriers to full disclosure (e.g. confidentiality clauses in legal agreements or the absence of disclosure platforms), these should be documented along with intended measures to overcome them. Where data on license registers is systematically disclosed, EITI reporting can focus on analysing and assessing the quality of disclosures.

This note provides guidance to multi-stakeholder groups (MSGs) on how to address barriers related to the disclosure of license registers and strengthen transparency surrounding extractive rights. It should be read alongside guidance on contract and license allocations (Requirement 2.2) and disclosures of beneficial ownership of license holders (Requirement 2.5).

### What can the data help answer?

- Which companies hold rights to explore and exploit oil, gas and mining resources? What commodities do these companies produce, and how long are their licenses valid for?
- 2) How long does it typically take from when a company applies for a license and when it is granted? Are there significant discrepancies in the time of award from one license to another?
- 3) Where are extractive activities allowed to take place? How have public disclosures helped clarify property rights and prevent conflicts over the geographical area or legal ownership of extractive activities?
- 4) Are contracts and licenses granted near local communities or in areas that are vulnerable to environmental degradation?

## **Overview of steps**

Steps	Key considerations	Examples
<b>Step 1:</b> Understand the license register	<ul> <li>Which agencies are authorised to grant oil, gas and mineral rights or licenses? Are they engaged in the EITI process?</li> <li>What are the existing licensing systems (i.e. manual or computer based?)</li> <li>Which entity is responsible to updating the register, and how often?</li> <li>Are there reforms to the current licensing systems underway?</li> </ul>	• Dominican Republic
<b>Step 2:</b> Assess the comprehensiveness of the license data	<ul> <li>How comprehensive is the register? Does it contain a record of all licenses and contracts awarded, including the licenses held by the companies covered in EITI reporting?</li> <li>Is the system up to date? How accurately does it reflect current license ownership? What is the process for updating the system?</li> <li>Does the register display information about the holders, coordinates, duration and commodity for each license?</li> <li>What legal and practical barriers prevent disclosure of information about all extractive industry licenses, if any?</li> </ul>	<ul> <li>Afghanistan</li> <li>Guinea</li> <li>Indonesia</li> <li>Mongolia</li> <li>São Tomé and Príncipe</li> <li>Togo</li> </ul>
<b>Step 3:</b> Ensure that the information is publicly available	<ul> <li>Where the license information is timely, comprehensive and publicly available online, does EITI reporting providing a link to the license registry?</li> <li>Where there are weaknesses in disclosures, how can EITI reporting help to identify and address gaps?</li> </ul>	<ul> <li>Albania</li> <li>Côte d'Ivoire</li> <li>Sierra Leone</li> </ul>

## **Requirement 2.3**

The objective of this requirement is to ensure the public accessibility of comprehensive information on property rights related to extractive deposits and projects.<sup>1</sup>

- a) The term license in this context refers to any license, lease, title, permit, contract or concession by which the government confers on a company(ies) or individual(s) rights to explore or exploit oil, gas and/or mineral resources.
- b) Implementing countries are required to maintain a publicly available register or cadastre system(s) with the following timely and comprehensive information regarding each of the licenses pertaining to companies within the agreed scope of EITI implementation:
  - i. License holder(s).
  - ii. Where collated, coordinates of the license area. Where coordinates are not collated, the government is **required** to ensure that the size and location of the license area are disclosed in the license register and that the coordinates are publicly available from the relevant government agency without unreasonable fees and restrictions. The disclosures **should** include guidance on how to access the coordinates and the cost, if any, of accessing the data. The government **should** also document plans and timelines for making this information freely and electronically available through the license register.
  - iii. Date of application, date of award and duration of the license.
  - iv. In the case of production licenses, the commodity being produced.

It is **expected** that the license register or cadastre includes information about licenses held by all entities, including companies and individuals or groups that are outside the agreed scope of EITI implementation, i.e. where their payments fall below the agreed materiality threshold. Any significant legal or practical barriers preventing such comprehensive disclosure **should** be documented and explained, including an account of government plans for seeking to overcome such barriers and the anticipated timescale for achieving them.

c) Where such registers or cadastres do not exist or are incomplete, any gaps in the publicly available information **should** be disclosed and efforts strengthen these systems documented.

1 EITI (2021), Validation Guide, https://eiti.org/document/2021-eiti-validation-guide#req23.

## How to implement Requirement 2.3



### Step 1 Understand the license register

In accordance with Requirement 2.3.b, implementing countries are required to maintain a publicly available register or cadastre system with information about all licenses applicable to the extractive sector. In preparing for disclosures of license data, the MSG is advised to gain an understanding of the currently available information about the licensing system. This would entail reviewing the types of rights that exist, how these are recorded and who is responsible for maintaining an overview of awarded extractive rights.

The MSG may wish to consider the following questions as a basis for understanding the license system:

- What types of licenses exist?
- Which agencies have the mandate to manage the hydrocarbon and mineral licenses? Are these agencies engaged in the EITI process?
- How do these agencies maintain an overview of licenses? Are there publicly available registers/cadastre systems? Is there more than one system (e.g. systems at national, regional and local levels)? If so, are the responsibilities between the relevant agencies clearly delineated?
- What type of system currently exists for keeping a record of existing licenses (i.e. manual or computer based?)
- How often is each register updated, and who undertakes this work?
- Does the system enable monitoring of the license? If so, is it efficient in doing so?
- Are there any reforms underway on the current licensing system(s)?

#### TERMINOLOGY

In the EITI Standard, a "license" refers to any license, lease, title, permit, contract or concession which the government confers on a company(ies) or individual(s) to grant rights to explore or exploit oil, gas and/or mineral resources.

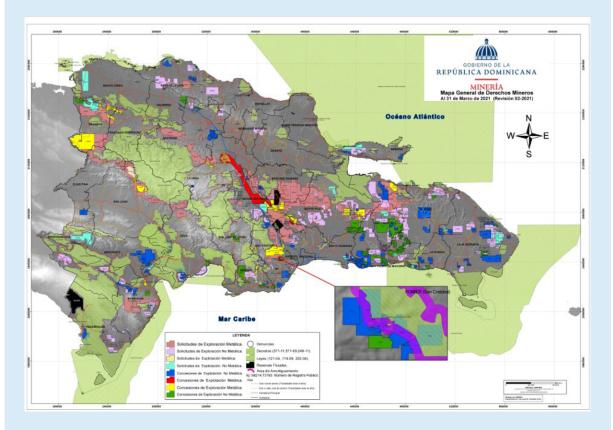
"Register" refers to the administrative system (physical or online) listing extractive licenses owned in a given sector.

A "cadastre" refers to a map that illustrates where rights are held, and contains information documented in the register such as license holders, geographical coordinates and commodities.

#### CASE STUDY

### **Dominican Republic** Cadastre at the Department of Cartography

In the Dominican Republic, the Ministry of Mines' Department of Cartography is responsible for publishing and maintaining the cadastre of extractive licenses, which is updated twice a year. The cadastre requires some manual inputs and presents a map of existing licenses.



Source: Gobierno de la República Dominicana Minería, "Mapa general de derechos mineros", retrieved from <a href="https://mineria.gob.do/index.php/mapas-de-concesiones/mapa-general">https://mineria.gob.do/index.php/mapas-de-concesiones/mapa-general</a>.

η	≡□	
Ľ		义

#### Step 2 Assess the comprehensiveness of information about licenses

MSGs are advised to review the contents of existing registries and to assess whether the information is comprehensive and reliable. The assessment should include an overview of licensing activity in the period under review.

In determining gaps in disclosure (not to be confused with identifying information contained in the systems that is not publicly accessible), the MSG is advised to consider the following questions:

- Which companies and licenses do the registries/cadastres cover? Do they include the licenses held by the companies covered in the scope of the EITI reporting cycle (as required by the EITI Standard)? If not, MSGs should present how much revenue is collected from the covered license holders as a percentage of total government extractive revenues.
- Once the scope of the registries is determined, what data is publicly available for all licenses, especially those held by companies included in EITI reporting? The following data points should be publicly accessible:
  - License holder name(s). This ensures public oversight over the companies operating in a country. It is a fundamental step for ensuring a comprehensive overview of the sector and holding license holders accountable.
  - **Coordinates.** This ensures stakeholders can assess whether companies adhere to property rights and licensing terms. However, license coordinates are not always collated in online registers or Excel tables that can easily be presented in physical EITI reports.

#### CASE STUDY

## Indonesia Monitoring geographical information

The civil society group Publish What You Pay Indonesia used coordinate data from EITI reporting to check if extractive activities were being conducted within the permitted area. The organisation equipped the indigenous community of Dayak People in West Kalimantan with drones to monitor the operations and compliance of extractive activities in their region. By assessing activities against license coordinate data, the community could ensure that companies were implementing good mining practices and complying with environmental standards.

Source: Publish What You Pay Indonesia (2015), Open Data + Extractive Industry, <u>https://pwypindonesia.org/en/open-data-extractive-industry-2/</u>, p. 4. Where coordinates are not collated, the government is still required to ensure that the area size and location of the license area are disclosed. Precise coordinates should still be accessible from the relevant government agency without unreasonable fees and restrictions. EITI reporting should include guidance on how to access the coordinates and the cost, if any, of accessing the data.

• Date of application, date of award and duration of the license or its expiry date. In analysing the period between the application and award of a license, the MSG could consider red flags (e.g. significant delays or the period is too short to effectively assess an application). This could allow for comparisons on the duration of license allocation between different companies.

#### CASE STUDY

### **Mongolia** Analysing the duration of the licensing process

In Mongolia, stakeholders analysed the dates of license applications and awards to calculate the average duration of the awarding process and improve the license allocation procedures. Transparency International Mongolia reviewed the potential risks brought about by fragmented or incomplete license data, and how EITI and other transparency initiatives could help addressing these risks by through transparent and high-quality licensing data.

Source: Transparency International Mongolia (2017), Mineral Licensing Corruption Risk Assessment Mongolia.

- **Commodity(ies)** produced or covered by the exploration license.
- How accurately do license registers reflect current license ownership (i.e. are the systems up to date)?
- How can users access changes in license ownership? Are transfers and historical information recorded in the register?
- Are there reforms underway to improve the comprehensiveness and timeliness of data disclosed in the license cadastre? If so, what are the expected timeframes for such reforms?

### **Togo** Exports without mineral rights and production

Togo is a big exporter of gold. According to EITI reporting, the country exports between 20 and 50 tonnes of gold each year. Yet no gold licenses are registered in Togo's cadastre. This may indicate a gap in the government's production reporting systems, or illegal gold transfers between Togo and neighbouring countries.

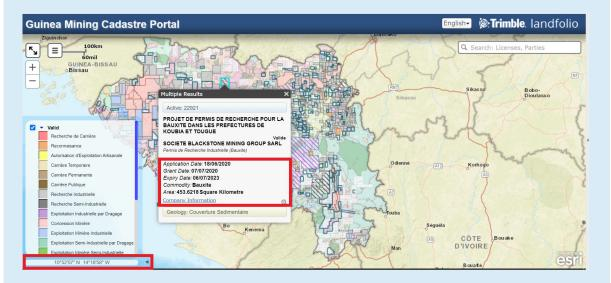
Source: ITIE Togo (2019), ITIE Togo Rapport 2017, pp. 157 and "2017 Togo Summary Data".

#### CASE STUDY

### Guinea Systematically disclosed licensing data

Guinea's online cadastre, developed by Trimble Land Administration, covers all data requirements under Requirement 2.3.b (license holders, application/award/expiry dates, commodities and coordinates). Data is updated on an ongoing basis through a computer-based system.

However, the cadastre map only reflects the current state of ownership. It should be completed by a record of previous owners and changes of ownership in cases where licenses have been sold or transferred.



Source: Guinea Ministry of Mines and Geology, "Guinea Mining Cadastre Map Portal", https://guinee.cadastreminier.org/en/.

## **Afghanistan** Disclosing contracts and beneficial owners

In addition to providing all the required data points, the online license register of the former Ministry of Mines in Afghanistan includes links to detailed beneficial owner information on license holders. Contracts tied to individual licenses were subsequently added and can be downloaded through the portal.

MoMP Transp Ministry of Mines and Petroleu		rtal <sup>a</sup>				APPLY ONLINE	EN V 🦲 LOGIN
n 👘 LICENSES	📇 OWNERS	🍰 PAYM	IENTS 😯	Ð			
	Start Date	License Code	Owner	Туре	Status	Province	Asset
License List		Filter	Filter by Owner	Filter by T	Filter <del>v</del>	Filter by Province	Filter by Asset
Total Records: 1147 Use corresponding filter options to find desired records	03-02-2021	SSML- MaWa 1/2012	شرکت ساخلیاتی الغاق Etifaq Behsod /ییسود Company	Small Scale Mining License - MAIDAN WARDAK	Active License	Maidan Wardak Province	Marble
	02-02-2021	SSML- Jowz 1/2021	حثیث اللہ قار ی Hashmatullah/زانہ Qarizada	Small Scale Mining License - JOWZJAN	Active License	Jawzjan Province Jowzjan Province District	Construction Stone

#### [Hashmatullah Qarizada/حشمت الله قارى زاده]

General	Licenses	Beneficia	al Owners				
Name	Date Acquir	red	Share Type	Percentage	Residence	Citizenship	Sex
حشمت الله قار ی ز اده	23-02-	-2021	directShares	100 %	AF	AF	Unspecified

Source: Afghanistan Ministry of Mines and Petroleum, "MoMP Transparency Portal", https://afghanistan.revenuedev.org/license. License registries must contain comprehensive license information identified above for all companies within the scope agreed by the MSG under <u>Step 2</u>. MSGs are also expected to ensure that registers will contain information about licenses held by all other entities that fall outside this scope.<sup>2</sup>

For the latter aspect where there are significant legal or practical barriers preventing comprehensive disclosure of licenses and contracts, the MSG should document and explain what these barriers are. The MSG should also ensure to document government plans seeking to overcome such barriers and the anticipated timeframe for achieving them. In the absence of government-led plans, the MSG is expected to consider measures for overcoming barriers and to engage with relevant counterparts to implement them. Common obstacles may include confidentiality clauses in legal agreements, lack of disclosure platforms or monitoring systems, conflicting departmental responsibilities or low technological capacity and resources.

#### CASE STUDY

### São Tomé and Príncipe Practical barriers preventing disclosure of date of applications

In São Tomé and Príncipe, the archiving system of the National Agency for Petroleum (ANP) did not allow for the application dates to be recorded for oil and gas licenses granted through direct negotiations. As a result, this data was not disclosed in online registers and EITI reports. However, Validation found that the ANP planned to address this gap as part of an update to its website in 2020.

Source: EITI (2020), "Validation of São Tomé and Príncipe 2019".

<sup>2</sup> The use of the term "expected" in the EITI Standard indicates that the MSG should consider the issue and document their discussions, rationale for disclosure/non-disclosure and any barriers to disclosure. See this link for more details: <u>https://eiti.org/document/eiti-standard-2019#terminology</u>



#### Step 3 Ensure that information is publicly available

Many countries systematically disclose some license data through online portals or online maps. Others use the EITI reporting to publish comprehensive license lists. To address information gaps in publicly accessible sources (see <u>Step 2</u>), the MSG should include missing information in EITI reporting. Where license disclosures are timely, comprehensive and publicly available online, the MSG can include a link to the license registry in EITI reporting or on the national EITI website.

The MSG's assessment and recommendations to strengthen disclosures should be documented and publicly accessible, for example through an EITI Report or on the national EITI website. In its assessment, the MSG might wish to consider the following:

- Where gaps of information are identified under <u>Step 2</u>, how could license registries be improved to capture all the required information?
- What additional information exists within current license registries that is not publicly accessible? How could this information be made publicly available?
- How is the data presented (i.e. can data be downloaded or view in <u>open formats</u>) and accessed (i.e. is it free to access and/or is registration required)?
- How can the record-keeping and management of license registries be improved, for current or historical data?

The MSG might also wish to consider how license data can be linked to other types of disclosures, such as the process for awarding licenses, the corresponding contracts and how the relevant government agencies can monitor the implementation of license holders' contractual obligations.

## **Sierra Leone** License register in open format

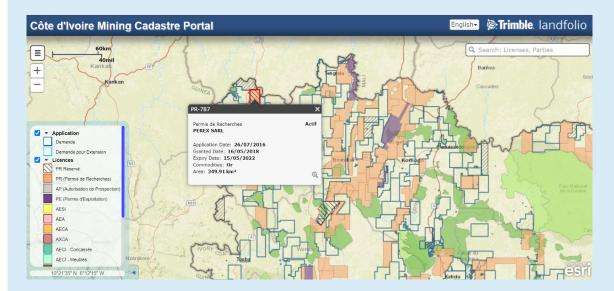
Sierra Leone's online license register, developed by the Revenue Development Foundation, is hosted by the National Minerals Agency. License data can be downloaded. However, some data points, such as the coordinates, might not be available. Access does require registration of basic information in order to use these features.

ALL WORKSPACES ~ EN ~ O HUGO PARET ~ Solutional Minerals Agency , Sierra Leone												
		📽 LICENSES	1									
License List Total Records: 1357 Use corresponding filter options to find	Filter by All filtering Q ODWN											
desired records		Start Date	License Code	Owner	Туре	Status	Province		Asset			
			Filter by	Filter by C	Filter by Type	Filter by <del>•</del>	Filter by P	rovince	Filter by A			
Revenue Development Foundation (c) 2021	۲	30-03-2021	GEL 14/2021	Tony Pro & Co.	Gold Exporter	Active License	BOMBALI I	District SHEBORA Chiefdo	Gold			

Source: Sierra Leone National Minerals Agency, "GoSL Online Repository", https://sierraleone.revenuedev.org/license.

## **Côte d'Ivoire** Geographical presentation of coordinates

Côte d'Ivoire's license register, developed by Trimble Landfolio (previously Flexicadastre), allows easy access to all license data, including coordinates. The cadastre allows for other types of layers to be included, such as artisanal mining zones, protected forests and national parks. The platform could be further improved by presenting data in table format or by adding a download function for further analysis.



Source: Côte d'Ivoire Ministry of Mines and Geology, "Côte d'Ivoire Mining Cadastre Portal", https://portals.landfolio.com/CoteDIvoire/en/.

### Albania EITI reporting addressing data gaps

Albania has several online license registers maintained by different administrations, including the Ministry of Energy (MIE), the National Agency of Natural Resources (AKBN), and the Albanian Geological Survey (SHGJSH). However, these registers are not comprehensive and do not provide license coordinates.

ALBEITI therefore maintains its own register of active licenses on its own website, updated manually twice a year, which includes coordinate information. ALBEITI verifies the information from source registers hosted by MIE, AKBN and SHGJSH and the National Business Centre. Prior to publication, ALBEITI also cross-checks lists disclosed by the Ministry of Energy and the regulator (MIE and AKBN) on their respective websites. Any discrepancy or inconsistency noted is resolved with the MIE and AKBN before any registers are updated in ALBETI's website. Coordinates missing from the three source registers are then added to the EITI repository.

This example demonstrates how the EITI process can address gaps in government and company disclosure systems in the short term. The longer-term aim should be to strengthen disclosures of existing license registries at the source.

Nr.	Nr i lejes	Data e aplikimit	Date e dhenies te licenses	Afati	Emri i subjektit	Nipt	Bashkia	Emertimi i vendburimit	Statusi I Lejes	Lloji i Mineralit	Siperfaqja			Rezerva m3	ton	Administratori
	126/1	02.09.2015	10.10.2017	10	Kumega shpk	J68118904D	Mat	Dukagjin, Rrethi Mat	AKTIV	Kuarc	0.052	46 19 100 46 19 154 36 19 154 46 19 100 46 18 990 46 18 790 46 18 700	44 22 728 44 22 800 44 22 730 44 22 722 44 22 816 44 22 830 44 22 900 44 22 900 44 22 824 44 22 824		30,500	Ermir Lufi
	223/1	02.08.2018	26.09.2018		Oskeola shpk.(Ish Kuarei- Bllacë shpk)	K81407085C	Pukë	Vrith, Pukë	PEZULLUAR	Krom	0.175	46 72 738 46 73 028 46 73 110 46 72 931 46 72 812 46 72 734 46 72 062 46 71 673 46 71 706 46 72 750 46 72 738	44 13 710 44 13 460 44 13 548 44 13 706 44 13 777 44 13 881 44 13 680 44 13 322 44 13 195 44 13 062 44 13 572	6,493		Lek Bicuku
	226	23.06.2011	29.12.2011	10	INERTOBETONI shpk	J64228817E	Sarandë	Lukovë Sarandë (Gur gëlqeror)	AKTIV	Gur gelqeror	0.1820	18 80 17 50 17 50 16 80	12 68 12 35 12 88		120,000	Skënder Muço
	232/2	24.12.2014	10.02.2016		GLOBAL-CHROME shpk (ish MineralInvest sh.p.k)	L92427008F	Tropojë	Maja e Gjate 2	AKTIV	Krom	0.01		44 43 500 44 43 500 44 43 600 44 43 600	7,114		Medi Çali
	234/1	24.12.2014	05.11.2015	10	Bledi shpk	K36811904G	Tropojë	Qafe Prushit 3	PEZULLUAR	Krom	0.019	46 85 875 46 86 000 46 85 875		4,255		Spartak Shahinaj
	5 253		01.04.1996	20	XHIRETON shpk	J71909005P	Bulqizē	Mali Lopes	AKTIV	Krom	0.045	45 92 180	44 38 900 44 38 780 44 38 940 44 39 020 44 39 100	4,727		Enton Zajmi

Source: EITI Albania, "Mining sector licenses register", https://www.albeiti.org/site/en/regjistri-minerar-eng/.

## **Further resources**

- EITI (2021), *Guidance Note: EITI Requirement 2.2,* <u>https://eiti.org/document/guidance-note-eiti-requirement-22.</u>
- Natural Resource Governance Institute and Open Contracting Partnership (2018), *Open Contracting for Oil, Gas and Mineral Rights: Shining a Light on Good Practice*, pp. 49-50, <u>https://resourcegovernance.org/sites/default/files/documents/open-contracting-for-oil-and-gas-mineral-rights.pdf</u>.



Rådhusgata 26 0151 Oslo Norway +47 222 00 800 secretariat@eiti.org <u>eiti.org</u>